APPENDIX 3: MINERALS AND WASTE LOCAL DEVELOPMENT SCHEME

Central & Eastern Berkshire Authorities

Joint Minerals & Waste Plan

Minerals & Waste Development Scheme

January 2020









Contents

1.	Introduction	1
	What is a Minerals & Waste Development Scheme?	1
	Why is a Joint Minerals & Waste Plan being prepared?	1
	What area will be covered by the Joint Minerals & Waste Plan?	3
	What resources are available for plan-making?	3
2.	Minerals & Waste Planning	5
	What is the Joint Minerals & Waste Plan?	5
	How does the Plan relate to other Plans and Strategies?	5
	National Planning Policy	5
	Regional Planning Policy	6
	Local Planning Policy	6
	Other relevant Strategies	7
	What are the key stages in document preparation?	7
	Joint Minerals & Waste Plan: Timetable	9
	Policies Map	.11
	Meeting the Duty to Cooperate	.11
	Local Aggregate Assessment	.11
	Plan assessment and appraisal	.11
	Plan monitoring	.12
	Potential risks to the timetable	.12
3.	Joint Minerals & Waste Plan: Evidence Base	.15
	Preparing a robust evidence base	.15
	Proposed evidence base	.15
G	lossary of Terms & Acronyms	16

Prepared by Hampshire Services
Hampshire County Council
www.hants.gov.uk/sharedexpertise



© Crown copyright and database rights 2019 Ordnance Survey 100018817 Derived from 1:50000 scale BGS Digital Data under Licence 2011/049F, British Geological Survey ©NERC

1. Introduction

What is a Minerals & Waste Development Scheme?

- 1.1 This Minerals and Waste Development Scheme provides a timetable for the production of the Joint Minerals and Waste Plan (JMWP) for Central & Eastern Berkshire. This covers the administrative areas of Bracknell Forest, Reading, Windsor & Maidenhead and Wokingham.
- 1.2 The Scheme sets out what planning policy documents will be prepared, the subject matter, which geographical areas they relate to and the various stages that each will go through, including opportunities for public participation.
- 1.3 Under the Planning & Compulsory Purchase Act 2004 as amended, all local planning authorities must prepare a Local Development Scheme¹. Similarly, a Minerals and Waste Development Scheme is prepared by a Minerals and Waste Planning Authority², and sets out the programme for preparing development planning documents including Local Plans.
- 1.4 This Minerals and Waste Development Scheme (2020) came into effect on XX January 2020 following approval by the relevant mineral and waste planning authorities.
- 1.5 The Development Scheme will be reviewed and rolled forward, when required, to take account of the plan-making progress and monitoring. The latest updates to it can be viewed on the relevant authority websites³.

Why is a Joint Minerals & Waste Plan being prepared?

1.6 It is important to keep plans up to date and make sure they are working to achieve the vision of the Central & Eastern Berkshire Authorities. As part of this we are preparing a JMWP.

¹ Planning & Compulsory Purchase Act 2004, part 2, section 15: www.legislation.gov.uk/ukpga/2004/5/contents

² Planning & Compulsory Purchase Act 2004, part 2, section 16: www.legislation.gov.uk/ukpga/2004/5/contents

³ Bracknell Forest Council: http://www.bracknell-forest.gov.uk/planningpolicy, Reading Borough Council: https://www.reading.gov.uk/readingldf, The Royal Borough of Windsor & Maidenhead: https://www3.rbwm.gov.uk/info/200209/planning_policy, Wokingham Borough Council: https://www.wokingham.gov.uk/planning-and-building-control/planning-policy/minerals-and-waste/

- 1.7 This new Plan will build upon the formerly adopted minerals and waste plans for the Berkshire area and improve, update and strengthen the policies and provide details of strategic sites that we propose will deliver the vision.
- 1.8 This is important because out of date plans allows less control over getting the right developments, in the right locations, at the right time for Central & Eastern Berkshire and could lead to more planning applications determined at appeal.
- 1.9 It is important that the project plan for preparation of the JMWP is realistic, 'fit for purpose', and that the timescales are justified based on the local circumstances (including its available resources). The timetables set out in this document therefore reflect:
 - The available resources (see below);
 - The need to build upon previous minerals and waste plans;
 - The Statement of Community Involvement requirements for each Authority;
 - The need to produce a robust and up-to-date evidence base;
 - The need to undertake Sustainability Appraisal and a detailed Habitats Regulations Assessment;
 - New guidance and emerging best practice; and
 - The need to undergo democratic processes at the various plan preparation stages for each of the four authorities involved.
- 1.10 Minerals and waste planning authorities are allowed to work together to prepare minerals and waste development documents⁴. The minerals and waste development plan document in this Scheme will be prepared, submitted and adopted by the four authorities as a joint document.
- 1.11 Each of the Development Schemes prepared by the Berkshire Authorities includes details of the preparation of the joint mineral and waste development document⁵. In addition, each of the mineral and waste planning authority are required to prepare their own Statement of Community Involvement.
- 1.12 In order to facilitate the production of the JMWP, the four mineral and waste planning authorities have formed a joint elected Member 'sounding board'. This comprises one representative Member from each authority. This acts as an advisory body on the preparation of the joint minerals and waste development document. The panel is entirely advisory and not a 'joint committee'. Each mineral and waste planning authority will 'adopt' the joint minerals and waste

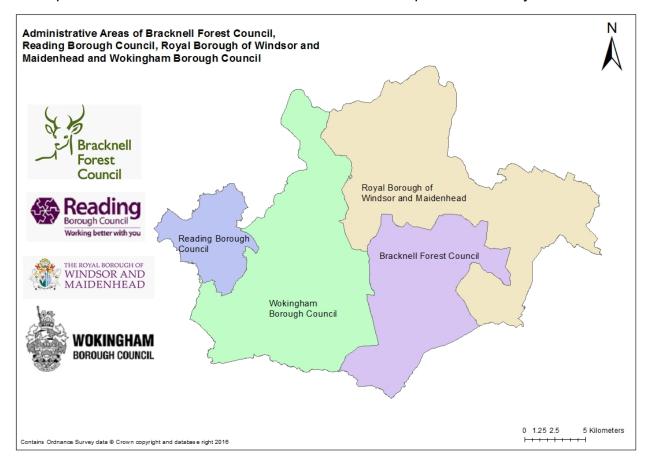
⁴ Under section 28 of the Planning and Compulsory Purchase Act 2004

⁵ As required under Section 15 of the Planning and Compulsory Purchase Act 2004

development document individually or a formal Joint Committee arrangement will be developed for decision-making purposes.

What area will be covered by the Joint Minerals & Waste Plan?

- 1.13 Mineral and waste planning issues are most appropriately addressed jointly so that strategic issues can be satisfactorily resolved. The Plan will cover the administrative areas of Bracknell Forest, Reading, Windsor & Maidenhead and Wokingham, all of which are minerals and waste planning authorities.
- 1.14 The map below indicates the administrative areas of each partner authority.



What resources are available for plan-making?

1.15 The Central & Eastern Berkshire Authorities have commissioned Hampshire Services (professional services provided by Hampshire County Council) to prepare the JMWP on their behalf. Hampshire Services contributes planning, specialist and managerial staff resources sufficient to prepare a sound plan. Hampshire Services has extensive experience in minerals and waste planmaking and working in partnership following the successful adoption of the Hampshire Minerals & Waste Plan in 2013 which was produced in partnership

- with Southampton and Portsmouth City Councils and the New Forest and South Downs National Park Authorities.
- 1.16 The Central & Eastern Berkshire Authorities have committed significant financial support to the preparation of the JMWP and also provide support and contribute some staff time where required.
- 1.17 The plan-preparation process will also be used as a vehicle to up-skill officers within the Berkshire Authorities on minerals and waste planning issues and their involvement provides invaluable local knowledge to the process.

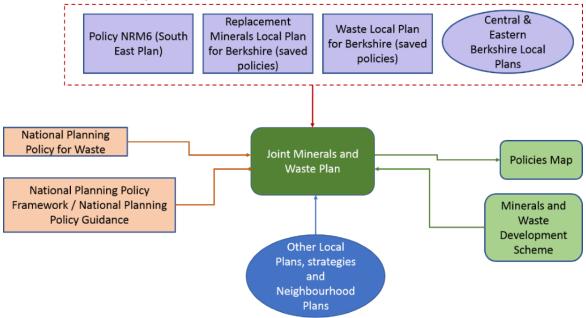
2. Minerals & Waste Planning

What is the Joint Minerals & Waste Plan?

- 2.1 The JMWP will be a Local Plan, supported by other development documents such as the Statement of Community Involvement for each Authority. The JMWP will cover the period up to 2036 and will replace or 'supersede' the currently adopted minerals and waste local plans for the relevant Berkshire authorities (see Para. 2.6).
- 2.2 The Local Plan will undergo an examination conducted by an independent Planning Inspector.
- 2.3 The image below shows the documents that make up the JMWP and the linkages to other strategies.

Current Development Plan Replacement Waste Local Plan Policy NRM6 (South Minerals Local Plan

Figure 1: Joint Mineral & Waste Plan related planning documents



How does the Plan relate to other Plans and Strategies?

National Planning Policy

2.4 The JMWP will need to accord with current planning policy and guidance on minerals and waste. The National Planning Policy Framework (NPPF) was

published in 2012 and subsequently revised in 2018 and 2019⁶. The National Planning Practice Guidance⁷ which sits alongside the NPPF was launched in 2014 and is a live document, updated as necessary by the Government. The Waste Management Plan for England⁸ was published in 2013, followed by the National Planning Policy for Waste⁹ which was published in 2014.

Regional Planning Policy

2.5 The South East Plan was partially revoked on 25 March 2013. Policy NRM6, which deals with the Thames Basin Heaths Special Protection Area, remains in place as a saved policy¹⁰ and is relevant to the plan area.

Local Planning Policy

- 2.6 The currently adopted minerals and waste plans for the Berkshire area are the Replacement Minerals Local Plan for Berkshire, adopted in 1995 and subsequently adopted alterations in 1997 and 2001¹¹ and the Waste Local Plan for Berkshire adopted in 1998¹².
- 2.7 The Minerals Local Plan and Waste Local Plan cover the administrative areas covered by the Central & Eastern Berkshire Authorities as well as Slough Borough Council and West Berkshire Council. While these plans covered the period until 2006, the Secretary of State directed that a number of policies in them should be saved indefinitely until replaced by national, regional or local minerals and waste policies. For Central & Eastern Berkshire these saved policies will be replaced by the JMWP, when it is adopted.
- 2.8 While the JMWP does not cover Slough Borough Council¹³ or the West Berkshire Council¹⁴, close coordination of the work between the various

https://assets.publishing.service.gov.uk/government/uploads/system/uploads/attachment_data/file/779764/NPPF_Feb_2019_web.pdf

⁶ National Planning policy Framework -

⁷ Planning Practice Guidance - https://www.gov.uk/government/collections/planning-practice-guidance

⁸ Waste Management Plan for England - https://www.gov.uk/government/publications/waste-management-plan-for-england

⁹ National Planning Policy for Waste - https://www.gov.uk/government/publications/national-planning-policy-for-waste

¹⁰ Natural Resource Management (NRM6) - http://www.bracknell-forest.gov.uk/south-east-plan-policy-nrm6.pdf

¹¹ Replacement Minerals Local Plan for Berkshire 2001 - http://www.bracknell-forest.gov.uk/replacement-minerals-local-plan-for-berkshire-2001.pdf

¹² Waste Local Plan for Berkshire. 1998. http://www.bracknell-forest.gov.uk/waste-local-plan-for-berkshire.pdf

 $^{^{13} \} Slough \ Borough \ Council \ minerals \ and \ waste \ policy - \underline{http://www.slough.gov.uk/council/strategies-plans-and-policies/minerals-and-waste.aspx}$

¹⁴ Emerging West Berkshire Minerals and Waste Local Plan - http://info.westberks.gov.uk/index.aspx?articleid=29081

Berkshire authorities will continue in order to plan for minerals and waste strategically and address any cross-border issues that may arise.

- 2.9 Each of the Central & Eastern Berkshire Authorities will continue to prepare its own Local Plan, which will focus on the areas of planning that are not related to minerals and waste. They include the following:
 - Bracknell Forest Local Plan¹⁵;
 - New Local Plan for Reading¹⁶;
 - Borough Local Plan for Windsor and Maidenhead¹⁷; and the
 - Local Plan Update for Wokingham¹⁸.

Other relevant Strategies

- 2.10 A Statement of Community Involvement (SCI) sets out the approach for involving the community in the preparation, alteration and continuing review of all development plan documents, and in publicising and dealing with planning applications. Each of the Central & Eastern Berkshire Authorities has adopted its own Statement of Community Involvement. These They are as follows:
 - Bracknell Forest SCI (adopted 2014)¹⁹;
 - Reading SCI (adopted 2014)²⁰;
 - Windsor and Maidenhead SCI (adopted 2016)²¹; and
 - Wokingham SCI (adopted 2019)²².

What are the key stages in document preparation?

2.11 All Local Plans have to go through prescribed procedures and are subject to wide public consultation and ultimately an independent public examination before they can be adopted. Local Plans are examined to assess their 'soundness' (i.e. whether they are fit for purpose and have been prepared in accordance with national regulations).

¹⁵ Comprehensive Local Plan for Bracknell - http://www.bracknell-forest.gov.uk/comprehensivelocalplan

¹⁶ New Local Plan for Reading - http://www.reading.gov.uk/newlocalplan

¹⁷ Borough Local Plan for Windsor and Maidenhead -

https://www3.rbwm.gov.uk/info/201026/borough local plan/1351/submission/1

¹⁸ Local Plan Update for Wokingham - http://www.wokingham.gov.uk/planning-policy/planning-policy-information/local-plan-update/

¹⁹ Bracknell Forest Council. Statement of Community Involvement 2014 - https://www.bracknell-forest.gov.uk/sites/default/files/documents/statement-of-community-involvement-2014.pdf

²⁰Reading Borough Council. Statement of Community Involvement 2014 -

http://www.reading.gov.uk/media/1051/Statement-of-Community-Involvement-Adopted-March-2014/pdf/Statement-Of-Community-Involvement-Mar14.pdf

²¹ Royal Borough of Windsor and Maidenhead. Statement of Community Involvement 2016 -

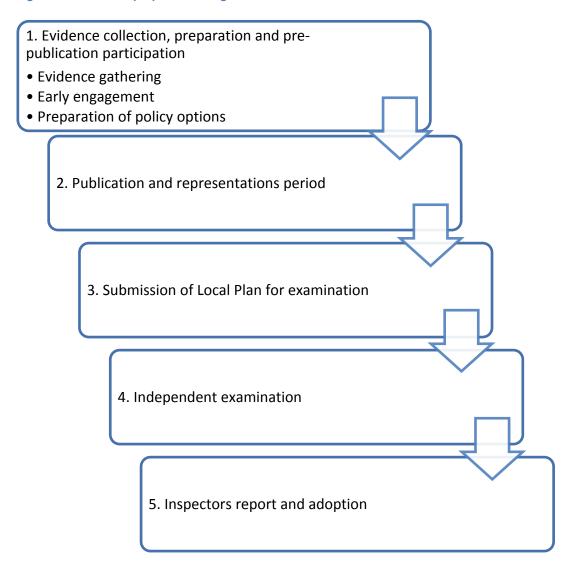
https://www3.rbwm.gov.uk/info/200209/planning_policy/460/statement_of_community_involvement/1

²²Wokingham Borough Council. Statement of Community Involvement 2019 -

http://www.wokingham.gov.uk/planning-policy/planning-policy-information/planning-policy-consultations/

2.12 Key stages in Local Plan preparation are as follows:

Figure 2: Local Plan preparation stages



Joint Minerals & Waste Plan: Timetable

2.13 The following table outlines the current (2020) timetable for the preparation of the JMWP²³.

Table 1: Plan preparation timetable

JMWP Key Milestones	Timescale	Description
Regulation 18 (Stage 1 - Issues & Options Preparation)	September 2016 – March 2017	Call for Sites Draft Plan Vision & Objectives Proposed content Evidence Base (Initial findings)
Regulation 18 (Consultation)	March 2017– September 2017	Consultation on the initial work and the various options
Regulation 18 (Stage 2 – Draft Plan Preparation)	July 2017 – May 2018	Draft Evidence Base Draft Plan based on Evidence Base and Consultation
Regulation 18 (Consultation)	June – November 2018	Consultation on the options selected as preferred
Regulation 18 (Focussed: Site Specific Preparation)	December 2018 – June 2019	Update Evidence Base Assess site
Regulation 18 (Consultation)	July – September 2019	Consultation on the new site and relevant assessments
Regulation 18 (Focussed: Sand and Gravel Provision & Operator Performance Preparation)	September – December 2019	Update Evidence Base Assess sites Review Area of Search approach Draft and amend policies
Regulation 18 (Consultation)	January – March 2020	Consultation on new sites, policies and Area of Search approach
Regulation 19 (Proposed Submission Document Preparation)	April – May 2020	Update Evidence Base Revise Plan based on Evidence Base and Consultation
Regulation 19 (Consultation)	June – September 2020	Consultation on the Plan to be submitted to the Secretary of State
Regulation 22 (Preparation)	October – November 2020	Update Evidence Base Proposed Modifications based on Evidence Base and Consultation

²³ Please note that shaded Milestones have been completed.

JMWP Key Milestones	Timescale	Description
Regulation 22	Winter 2020	Submitting the Plan to the Secretary of
(Submission to SoS)		State who appoints a Planning Inspector
Regulation 24 (Public	Spring 2021	Pre- Examination Hearing
Examination)		Planning Inspector examines the Plan
Regulation 25	Summer 2021	Planning Inspector delivers his report on
(Inspector's Report)		the Plan
Regulation 26 (Adoption)	Winter 2021	All authorities adopt the Plan, as
		modified by Planning Inspector

Policies Map

2.14 A Policies Map will form part of the JMWP and is being prepared simultaneously with the Plan. The Policies Map illustrates geographically how the policies of the Local Plan are to be applied. The minerals and waste Policies Map prepared for the JMWP will sit alongside the other Policies / Proposal Maps prepared by the Central & Eastern Berkshire Authorities for other Local Plan work.

Meeting the Duty to Cooperate

- 2.15 In preparing the JMWP, the Central & Eastern Berkshire Authorities will fulfil their duty to cooperate with:
 - Neighbouring Minerals & Waste Planning Authorities (and those with a resource relationship e.g. Somerset);
 - Statutory consultees organisations such as Natural England, Historic England and the Environment Agency that need to be involved in planning for minerals or waste; and
 - Those organisations and communities that have a mineral or waste interest or that may be impacted by the proposals.
- 2.16 A report showing how the requirements to fulfil the duty to cooperate have been met is being prepared as part of the evidence base. This includes details of Statements of Common Ground that have been prepared to cover strategic issues.

Local Aggregate Assessment

2.17 The Local Aggregate Assessment (LAA) is prepared annually and is a report that considers the sale and movements of aggregates in the local authority that produces it. The Central & Eastern Berkshire Authorities work together with to produce a Joint Local Aggregate Assessment. This document forms an important part of the Evidence Base for the JMWP.

Plan assessment and appraisal

2.18 The policies and proposals in the JMWP are being assessed to ensure that they contribute to the aims of sustainable development. The assessment includes Sustainability Appraisal (which incorporates assessment as required under the Strategic Environmental Assessment (SEA) Directive), Habitats Regulation Assessment and a Strategic Flood Risk Assessment.

2.19 Local government authorities are subject to the public sector equality duty under the Equality Act 2010²⁴. An Equalities Impact Assessment will be produced in order to ensure that the JMWP meets this duty.

Plan monitoring

- 2.20 In accordance with the Planning and Compulsory Purchase Act 2004, as amended by The Localism Act 2011, local authorities are required to produce a Monitoring Report, containing:
 - information on how the preparation of the minerals and waste DPDs are progressing; and
 - the extent to which the policies set out in the associated documents are being implemented.
- 2.21 Previous Monitoring Reports looked at the Central & Eastern Berkshire Authorities in conjunction with Slough Borough Council and West Berkshire Council²⁵.
- 2.22 As the JWMP will be a plan across four authorities, its preparation and implementation will be monitored through a single Joint Authority Monitoring Report for these four authorities, produced on an annual basis following adoption.

Potential risks to the timetable

- 2.23 The plan preparation process has a number of risk elements including:
 - Staff Resources;
 - Funding; and
 - Democratic timetables.
- 2.24 The Central & Eastern Berkshire Authorities have a variety of procedures in place to mitigate these risks.
- 2.25 The key risks and mitigation measures are outlined Table 2.

²⁴ Equality Act 2010 - http://www.legislation.gov.uk/ukpga/2010/15/contents

²⁵ Minerals and Waste monitoring Report for year 1 April 2009 to 31 March 2010 - http://www.wokingham.gov.uk/EasySiteWeb/GatewayLink.aspx?alld=275719

Table 2: Key risks and mitigation measures

Risk	Why	Level x likelihood of Impact	Mitigation / minimisation measures
Staffing and resources	Minerals and waste planning requires specialist staff, while government spending cuts continue to affect resources across all Councils.	Low	The Central & Eastern Berkshire Authorities have resolved to allocate appropriate resources for the production of the JWMP. Hampshire County Council has been commissioned to prepare the JMWP based on a history of preparing a current minerals and waste plan, as well as staff skills and resources. Regular updates will be provided, and progress will be closely monitored by the Central & Eastern Berkshire Authorities
Potential change in national and local political control/ leadership	There may be future changes to legislation and guidance introduced by a new Government. There may be changes in the political composition and outlook of one or more of the Berkshire authorities.	Medium	Changes in policy and guidance will be monitored and assessed for their impact on the content of emerging documents. The JWMP will be based upon the information available at that time. Advice will be sought from the Ministry of Housing, Communities and Local Government and the Planning Inspectorate, as appropriate. Locally, officers will work closely with Members.
Legal Compliance / Soundness / Legal Challenge	The JMWP will be assessed by a Planning Inspector as to whether it has followed legislation and is sound (a suitable plan for the local circumstances, based on relevant policy and a robust evidence base).	Medium	The Councils will seek to ensure that the Local Plan is legally compliant, "sound", based upon a robust evidence base, and has a well audited consultation process in order to minimise the risk of legal challenge. The Councils will work closely with the Planning Inspectorate at all stages to ensure the tests of soundness are met. The Council will take account of other advice available such as from the Planning Advisory Service and tools such as 'self assessment toolkits' in respect of the Local Plan process. The Council will also take legal advice on the plan process as appropriate.

Local opposition	Minerals and waste plans can lead to high levels of local interest and/or local opposition to proposals.	Medium	Information and opinions from the public need to be fully considered during planmaking and contribute to the development of a sound plan. In order to maximise the effect local stakeholders have on the JWMP, early engagement will be essential. Additional time should be programmed for consultation and subsequent analysis of responses of any controversial documents.
Partnership working	While partnership working will bring benefits in the preparation of the JMWP, it can also introduce delays due to differing positions or democratic timetables and processes.	Medium	There is a need to share timetables, as well as engage and maintain good working relationships. Consideration will be given to the governance of joint work and decision making at various milestones, prior to the commencement of work.

3. Joint Minerals & Waste Plan: Evidence Base

Preparing a robust evidence base

- 3.1 Planning authorities are urged to ensure that effective programme management techniques are employed in progressing and orchestrating the production of the evidence base for plan work.
- 3.2 The robustness of our evidence base will be reviewed annually, and further studies produced as appropriate.
- 3.3 A number of studies should be completed prior to public participation on minerals and waste planning documents, in order to ensure that all the key issues have been identified at an early stage.
- 3.4 It is also important that the evidence base is complete and robust prior to publication of the plans. This will help demonstrate that the proposed plans are the most appropriate considering all the options and based on the available evidence.

Proposed evidence base

- 3.5 Gathering of evidence is an ongoing process and must be continued throughout the plan preparation process. Some studies, such as annual waste and minerals data, are 'living documents'. To inform the evidence base, the Authorities will make use of a substantial amount of secondary data and collected data.
- 3.6 Examples include data on:
 - Municipal waste arisings, transfer, treatment and disposal;
 - Other waste streams and movements:
 - Capacity of waste operations;
 - Site appraisals;
 - Site operations (any noise or air quality issues);
 - Minerals resources;
 - Demand for minerals; and
 - Public opinion.
- 3.7 As the evidence base is prepared any completed or draft supporting documents will be available to view on the dedicated Joint Plan consultation website²⁶.

²⁶Joint Minerals & Waste Plan consultation website: www.hants.gov.uk/berksconsult

Glossary of Terms & Acronyms

Central & Eastern Berkshire Authorities - Bracknell Forest Council, Reading Borough Council, the Royal Borough of Windsor & Maidenhead and Wokingham Borough Council.

Development Plan - Planning law (section 38(6) of the Planning and Compulsory Purchase Act 2004 and section 70(2) of the Town and Country Planning Act 1990) requires that decisions on planning applications should be made in accordance with the development plan unless material considerations indicate otherwise. The Development Plan for each of the Central & Eastern Berkshire Authorities includes Policy NRM6 of the South East Plan, the saved policies of the Minerals and Waste Local Plans and the latest Local Plans in that authority. It is important that all documents comprising the Development Plan are read together.

Equalities Impact Assessment (EqIA) - An equality impact assessment (EqIA) is a process designed to ensure that a policy, project or scheme does not discriminate against any disadvantaged or vulnerable people.

Habitats Regulation Assessment (HRA) - Statutory requirement for Planning Authorities to assess the potential effects of land-use plans on designated European Sites in Great Britain. The Habitats Regulations Assessment is intended to assess the potential effects of a development plan on one or more European Sites (collectively termed 'Natura 2000' sites). The Natura 2000 sites comprise Special Protection Areas (SPAs) and Special Areas of Conservation (SACs). SPAs are classified under the European Council Directive on the conservation of wild birds (79/409/EEC; Birds Directive) for the protection of wild birds and their habitats (including particularly rare and vulnerable species listed in Annex 1 of the Birds Directive, and migratory species).

Joint Minerals and Waste Plan (JMWP) - The Local Plan covering minerals and waste policy and site allocations that the Central & Eastern Berkshire Authorities are jointly preparing. This document will replace the saved policies from the current Minerals and Waste Plans.

Local Plan - Local Plans have statutory development plan status and are subject to rigorous procedures involving community involvement and formal testing through examination by an independent Planning Inspector to assess whether a plan has been prepared in accordance with the Duty to Co-operate, legal and procedural requirements and whether it is sound. Local Plans usually deal with non-minerals or waste matters but are required to refer to relevant minerals and waste plans.

National Planning Policy Framework (NPPF): Published in March 2012 and subsequently updated in 2018 and 2019, the NPPF sets out the Government's planning policies for England and how these are expected to be applied.

Planning Practice Guidance (NPPG) - The NPPG (March 2014) is an online resource setting out further detail on the Government's national planning policies set out in the NPPF.

Soundness - The National Planning Policy Framework (NPPF) contains a series of tests, against which local plans are examined to assess whether the plan has been produced in the right way and provides an effective planning framework for the area it covers. These 'tests of soundness' are set out as follows in the NPPF:

- a. Positively prepared providing a strategy which, as a minimum, seeks to meet the area's objectively assessed needs; and is informed by agreements with other authorities, so that unmet need from neighbouring areas is accommodated where it is practical to do so and is consistent with achieving sustainable development;
- b. Justified an appropriate strategy, taking into account the reasonable alternatives, and based on proportionate evidence;
- c. Effective deliverable over the plan period, and based on effective joint working on cross-boundary strategic matters that have been dealt with rather than deferred, as evidenced by the statement of common ground; and
- d. Consistent with national policy enabling the delivery of sustainable development in accordance with the policies in this Framework.

Stakeholder - Any person or organisation expected to have a concern or interest in a particular minerals and waste development, site or policy.

Statement of Community Involvement (SCI) - A document which sets out how a Council will engage with communities in reviewing and preparing planning policy documents and consulting on planning applications.

Strategic Environmental Assessment (SEA) - A system of incorporating environmental considerations into policies, plans, programmes and part of European Union Policy. It is sometimes referred to as strategic environmental impact assessment and is intended to highlight environmental issues during decision-making about strategic documents such as plans, programmes and strategies. The SEA identifies the significant environmental effects that are likely to result from implementing the plan or alternative approaches to the plan.

Supplementary Planning Document (SPD) - A type of planning document that provides support and additional detail on the implementation of policies contained in

Local Plans. An SPD is a material consideration but carries less weight than a Local Plan.

Sustainability Appraisal (SA) - Examines the impact of proposed plans and policies on economic, social and environmental factors, and ensures that these issues are taken into account at every stage so that sustainable development is delivered on the ground. It also appraises the different options that are put forward in the development of policies and the process of allocating sites.

Thames Basin Heaths Special Protection Area (TBHSPA) - A group of heathland sites distributed across Berkshire, Surrey and Hampshire that support important breeding populations of lowland heathland birds (especially the Nightjar, Dartford Warbler and Woodlark). The area is designated for its interest under a European Wildlife Directive (and subject to the assessment procedure set out in the Habitats Directive) in order to protect the important species of birds that live within them.